


Snowmass 05 - GG 4 - Civil and Siting





Snowmass 05 - GG 4 - Civil and Siting

GG 4 Recommendations

The CFS Effort Should Remain a Distinct Group within the GDE Organization

We Would Like to Identify a Single Point of Contact within Each Other GDE Working Group for Two-Way Information Exchange

A Similar Matching Point of Contact will be Identified within the CFS Group for Each Other Working Group

The CFS Group will Take an Active Part in the
Organization of Future Meetings to Ensure
Dedicated Interaction Time for Working
Group Points of Contact with Our Group



Snowmass 05 - GG 4 - Civil and Siting

GG 4 Recommendations cont.

Our Group, with all Available Guidance, Will Generate a Proposal to the GDE for the Format of the Regional Sample Sites Information to be Included in the BCD and RDR

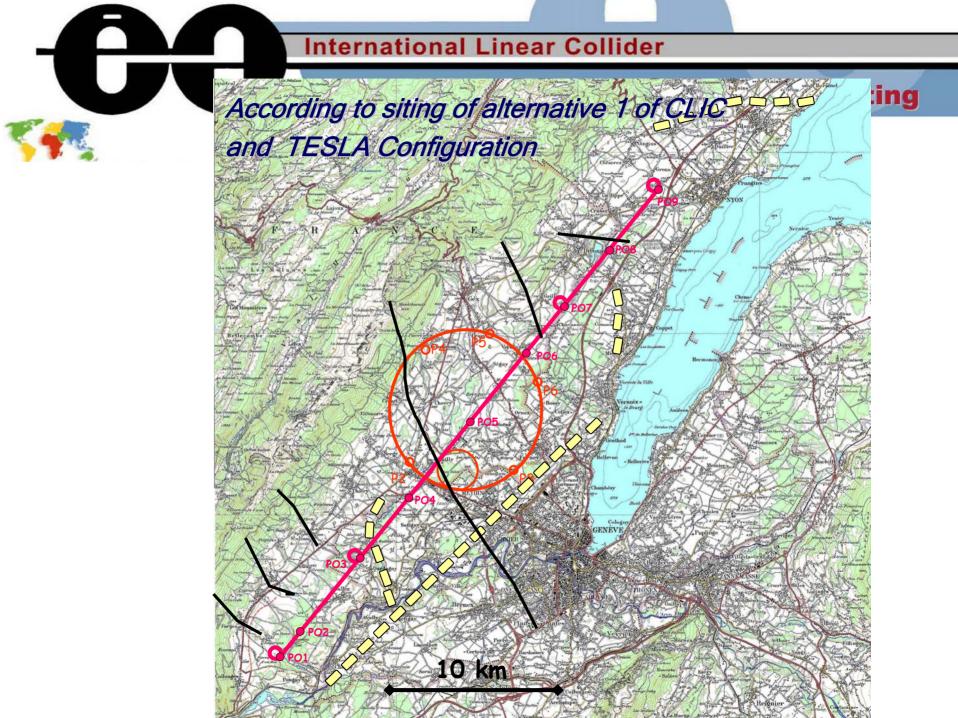
Our Group will Generate a Criteria Configuration List which will Serve as the CFS Group Tool for Configuration Management of the Conventional Facilities Design Effort

Our Group will Utilize the ILC Website for All Public Information Posting and as a Link to the EDMS for Site Sensitive and Work in Progress Information



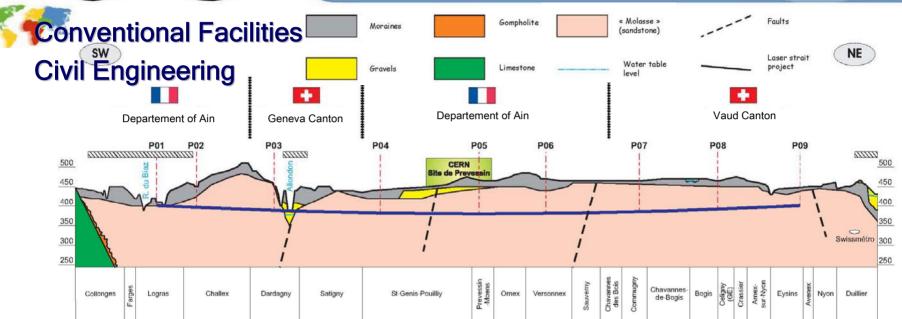
Snowmass 05 - GG 4 - Civil and Siting







Snowmass 05 - GG 4 - Civil and Siting



Longitudinal section, average depth 60 m

- Average speed of TBMs in Molasse (sandstone) 20 m / day
- Use of 4 TBMs simultaneously, total duration of excavation : 22 months (hence approximately 42 months if 2 tunnels and 4 TBMs)
- Through Allondon depression (gravels) above water level
- Several shafts pass through water bearing moraines before reaching molasse rock



Snowmass 05 - GG 4 - Civil and Siting



Final Draft 16 Aug. 2005

Conventional Facilities Site Considerations

This document is under Configuration Control and requires change control. Document CFAS-002

1 Site Impacts on Critical Science Parameters

- 1A Configuration (Physical Dimensions and Layout)
- .1 Usable length and width
- .2 Flexibility for Adjustment of Alignment
- .a Adaptable to Laser Straight
- .b Adaptable to Earth Curvature
- .3 Depth of Tunnel
- .4 Depth of Interaction Halls
- .5 Accessibility to Tunnels
- 1B Performance (Vibration and Stability
- .1 Natural Vibration/Noise Sources
 - .a Geologic Dynamic Properties
 - .b Seismic
 - .c Volcanoes
 - .d Rivers
 - .e Water Falls
- .2 Cultural Vibration/Noise Sources
 - .a Active Railway
 - .b Main Highway
 - .c Active Quarries
 - .d Other Major Man Made Activities

2 Scientific /Institutional Support Base

- 2A Proximity to a High Energy Physics Laboratory
- 2B Proximity to a Major Related Federal Research Laboratory
- 2C Proximity to Major Educational or Science Institution

3 Land Acquisition

- 3A Land Availability Along the Alignment
- 3B Estimate # of Land Ownership Along the Alignment
- 3C Land Cost
- 3D Future Development Impact
- 3E Usage of Surface
- 3F Within A Single Governing Body
- 3G Support of Government
- 3H National Parks
- 31 Sub-surface Easement Availability
- 3J Underground Land Ownership

4 Environmental Impacts

- 4A Surface Impact
- .1 Wetlands & other Waters of the State
- .2 Protected Lands
- 3 Endangered Species
- .4 Permitting Complexity

5 Construction Cost Impacts (cont.)

- 5C Climate
 - .1 Snowfall
 - .2 Average Ambient temperature
 - .3 Average underground temperature
 - .4 No of days rainfall
- 5D Environmental Restrictions
- 5E Accessibility
- 5F Site Utility Support & Installation
- 5G Proximity and Fees for Soil Borrow and Disposal Areas
- 5H Local Labor
 - .1 Construction Rate Index
 - .2 Skilled Labor
 - .3 Scientific and Professional
 - .4 Specialized
- I Type of Rock (Layers)
- 5J Estimated Advance Rate

6 Operational Cost Impacts

- 6A Cost of Power
- 6B Local Labor
 - .1 Construction Rate Index
- 6C Water for Cooling Systems
- 6D Cryogenic Requirements
- 6E Maintenance Requirements


7 Environment, Safety and Health Issues

- 7A Life Safety
 - .1 Egress Performance Measures
 - .2 Underground Hazard
 - .a Oxygen Deficiency Hazard Ventilation

 - .b Physical Hazards
 - .c Fire
- 0 Underground Stored Energy Sources
- 7B Urgent Care and Local Response Support
- 7C Security
- 7D Presence of natural oil and/or natural gas (CH4)

8 Regional Infrastructure Support

- 8A Electrical Power (Availability and Reliability)
- 8B Cooling Water (Availability and Reliability)
- 8C Distance to a major seaport
- 8D Communities within commuting distance
- 8E Closeness to interstate highways and roads
- 8F Travel time to nearest major airport



Snowmass 05 - GG 4 - Civil and Siting

Conclusions

The CFS Group has Made a Good Start

Regional Site Assessment Process


Developed a Schedule for CFS Work through December, 2005

Preliminary Work on Conventional Facilities Criteria
Document

Proposed Format for CFS Portion of BCD

Proposal for Interaction with Other Working Groups

Identified Issues that need Resolution (the sooner the better)



Snowmass 05 - GG 4 - Civil and Siting

Outstanding Issues with Direct Impact on CFS Progress that will Require Further Discussion and Resolution with Other Working Groups

1 Tunnel vs 2 Tunnel

Laser Straight vs Curved or Segmented

Shape and Length of Damping Rings

Shape and Configuration of Sources

1 vs 2 Interaction Regions



Snowmass 05 - GG 4 - Civil and Siting



Outstanding Issues cont.

Beam Dump Configuration

Crossing Angle

Overall Linac Length (Accelerating Gradient of RF Cavities)

Access Shaft Spacing

Possible Phasing of Construction to Match Available Funding